

To: Council

On: 14 December 2023

Report by: Director of Finance and Resources

Heading: Statutory Review of Polling Places and Polling Districts

1. Summary

- 1.1 In terms of the Representation of the People Act, 1983, as amended, local authorities are required to divide their area into polling districts for the purposes of parliamentary and other elections and to designate polling places for these polling districts and keep them under review.
- 1.2 The Electoral Registration and Administration Act 2013, further amended the Representation of the People Act 1983 by introducing a statutory duty for all polling districts and polling places to be reviewed by the end of January 2015 and at least every 5 years thereafter.
- 1.3 The current polling arrangements following the previous statutory review were approved by Council on 5 December 2019, for use in all elections thereafter in the period to the next review.
- 1.4 In conducting the review, authorities must:
 - (a) seek to ensure that all electors in the constituency have such reasonable facilities for voting as are practicable in the circumstances; and
 - (b) seek to ensure that so far as is reasonable and practical, the polling places they are responsible for are accessible to all electors, including those who are disabled, and when considering the designation of a polling place, must have regard to the accessibility needs of persons with disabilities.

- 1.5 In that regard, an initial notice was published on 11 June 2023 giving details of the timetable for and scope of the review, and the consultation process and inviting comments on the current arrangements. In addition, notice was given to key groups, including councillors, Council departments, community councils, Renfrewshire Valuation Board, the local Disability Liaison Group and Capability Scotland for their interest.
- 1.6 A second notice was published in October 2023 and the comments received from both phases of the consultation are set out in Appendix 4 to this report. This Appendix also sets out alternative arrangements for two polling places that have become unavailable since the last review in 2019: it is suggested that the Tannahill Centre replaces St Ninian's Church Centre and Our Lady of Peace Primary School replaces Linwood Parish Church Hall. Appendix 5 identifies local housing developments that might impact on polling arrangements.
- 1.7 The 2023 Review of UK Parliament Constituencies Boundary Commission for Scotland Final Recommendations were laid before Parliament on 28 June 2023. An Order was submitted to the Privy Council giving to the recommendations of the four UK Commissions. At the Privy Council meeting on 15 November, His Majesty The King made the Order in Council the Parliamentary Constituencies Order 2023 (SI 2023/1230) to implement the recommendations in the reports across the UK. The Order came into force on 29 November and the new parliamentary constituencies will take effect at the next UK Parliamentary General Election called after this date. The changes made to the Parliamentary Constituency Boundaries require a number changes to polling districts and these are detailed in the report.
- 1.8 A polling scheme showing the polling places is also attached as Appendix 3 for approval.
- 1.9 It is a requirement that the Returning Officer shall comment on the proposals. The draft polling scheme presented here has been the subject of consultation with the Returning Officer who has endorsed the proposals.
- 1.10 At the meeting of Council held on 22 June 2023 a timetable for the review process was agreed and this is set out in paragraph 3.5 of this report.

2. Recommendations

Council is asked to:

- 2.1 Consider approval of the polling places as set out in the appendices to this report for use in all elections and referenda until the next review.
- 2.2 Homologate the changes made to the polling districts required by the Parliamentary Constituencies Order 2023.

3. Background

- 3.1 The Representation of the People Act 1983 as amended by the Electoral Registration and Administration Act 2013, introduced a duty for all polling districts and polling places to be reviewed by the end of January 2015 and at least five-yearly thereafter.
- 3.2 Here in Renfrewshire, the polling districts and polling places were last reviewed and approved by Council in December 2019.
- 3.3 Although the review is conducted on the basis of UK parliamentary constituencies the proposed polling district boundaries and polling places shown in the appendices to this report also align with the Scottish Parliamentary constituency boundaries and accommodate council ward boundaries, thus avoiding the necessity for differing polling schemes for different types of election.
- 3.4 It should be noted that the Scottish Parliamentary constituency boundaries for Paisley, Renfrewshire North and West, and Renfrewshire South include parts of East Renfrewshire and Inverclyde Councils' areas. These Councils will review the polling districts and polling places for these areas as part of their own authorities' statutory reviews.
- 3.5 The timetable for the conduct of the review in Renfrewshire is as follows:

| 1 | Notice Published | 1 June 2023 |
|---|--|-------------------|
| 2 | Representations by interested parties were sought by | 1 August 2023 |
| 3 | Council will consider a report on the initial proposals on | 28 September 2023 |
| 4 | The Council will consider all representations received and will produce draft proposals for public consultation by | 9 October 2023 |
| 5 | Further comments/suggestions on these proposals must be received by | 1 December 2023 |
| 6 | Final proposals, having regard to any comments/suggestions received will be considered by Council on | 14 December 2023 |

- 3.6 In accordance with the timetable, public notice was given in the week commencing 1 June 2023 of the Council's intention to undertake the review and inviting preliminary comments on the existing polling arrangements.
- 3.7 Public notice was given by advertisement in local libraries, the Council's website, and Council offices, and maps and documents showing the current polling arrangements were made available for public inspection.
- 3.8 In addition, individual notice was given to councillors, community councils, the local Disability Liaison Group and Capability Scotland, for their interest.
- 3.9 An inspection of polling places has been carried out by officers prior to this meeting of Council with regard to location, suitability of access and availability.

- 3.10 To date all polling places have been found to be fully accessible by persons with disabilities either through existing permanent arrangements in place or enhanced by temporary ramping or additional signage where possible.
- 3.11 Arising from the preliminary consultation exercise, only one comment was received, from Johnstone Community Council, advising that it had no objections to the proposals. One further comment was received following the second consultation exercise suggesting that the ON-X sports centre be considered as an alternative to Our Lady of Peace Primary School which, in turn, had been used as an alternative polling place when Linwood Parish Church Hall became unavailable. Appendix 4 addresses these comments and also sets out alternative arrangements for two polling places that have become unavailable since the last review in 2019: it is suggested that the Tannahill Centre replaces St Ninian's Church Centre and Our Lady of Peace Primary School replaces Linwood Parish Church Hall.
- 3.12 Since the last statutory review there has been significant housing development in the Renfrewshire Council area. Appendix 5 identifies local housing developments that might impact on polling arrangements. While it is anticipated that most of these potential increases in the number of voters can be accommodated within existing polling arrangements, population trends will be monitored throughout the lifetime of the approved polling plan and adjustments may be made to the number of polling stations at each polling place as required.
- 3.13 The 2023 Review of UK Parliament Constituencies Boundary Commission for Scotland Final Recommendations were laid before Parliament on 28 June 2023. An Order was submitted to the Privy Council giving to the recommendations of the four UK Commissions. At the Privy Council meeting on 15 November, His Majesty The King made the Order in Council - the Parliamentary Constituencies Order 2023 (SI 2023/1230) - to implement the recommendations in the reports across the UK. The Order came into force on 29 November and the new parliamentary constituencies will take effect at the next UK Parliamentary General Election called after this date. The changes made to the Parliamentary Constituency Boundaries require a number changes to polling districts as detailed below. Given the dates the Order came into force, the Electoral Registration Officer at Renfrewshire Valuation Joint Board was required to publish a new electoral register on 1 December on the revised boundaries. This meant that Council officers were required to supply revised and renumbered polling districts on the revised boundaries to the ERO in advance of this Council Meeting.
- 3.14 The changes to UK Parliamentary Boundaries result in various changes to the existing polling districts as a number are included in the new Inverclyde and Renfrewshire West UK Parliamentary constituency. There are also a number of changes to the Paisley and Renfrewshire North and Paisley and Renfrewshire South constituencies. Appendix 1 sets out the changes required on a ward-byward basis. Appendix 2 contains maps showing each of the changes. Where any polling district becomes part of the new Inverclyde and Renfrewshire West

- UK Parliamentary constituency the electoral arrangements for a UK General Election will fall to the Returning Officer for the Inverclyde Council Area. For all other elections they will remain with the Renfrewshire Returning Officer.
- 3.15 In Ward 3 former polling district SP01 moves entirely to the Paisley and Renfrewshire North Constituency. The polling district is therefore renumbered as NP08.
- 3.16 In Ward 4 the former polling district SP05 requires to be split. The majority of district moves to the Paisley and Renfrewshire North Constituency and that portion of the polling district is renamed NP07. The remainder of former polling district, between Greenhill Road and Well Street, remains within the Paisley and Renfrewshire South Constituency and has now been amalgamated with SP06. Any electors withing that small area will now vote at the West End Community Centre.
- 3.17 In Ward 5 the former polling district SP12 requires to be split. The majority of district remains unchanged. However, the change in boundaries has required the creation of a new small polling district. This has been numbered as NP09. There are no electors within that district and it is unlikely that there will ever be electors within that district. However, all districts must have polling places allocated to them. Electors, if any in the future, will vote at the Disability Resource Centre for UK Parliamentary Elections and at Paisley Marriage Suite for Scottish Parliamentary and Local Government Elections. It is hoped that the anomalies created by this boundary change may be addressed in future reviews of the Scottish Parliamentary and Council Ward boundaries.
- 3.18 In Ward 8 the former polling district NP07 is now in the Paisley and Renfrewshire South Constituency and renamed SP01. The former polling district NP08 also moves to that constituency and is renumbered SP05.
- 3.19 In Ward 10 there are a number of changes required. Former polling district NN14 requires to be split. The majority of district is now in the Inverciyde and Renfrewshire West constituency and that part is numbered IN03. The remaining part of previous district remains in the Paisley and Renfrewshire North Constituency. There are currently 31 electors within that district. Given that for UK General Elections Houston and Killellan Church Halls will be administered by Inverclyde's RO, it is not appropriate for the voters within NN14 to vote at that location. Therefore it is proposed that will vote at Inchinnan Primary School for UK, but revert to Houston and Killellan Church Halls for Scottish Parliamentary and Local Government Elections. Former polling district NS01 requires to be split. The majority of district is now in the Paisley and Renfrewshire South constituency and that part is renumbered as SS17. The remaining part of the former district will be renumbered as NS05. Currently there are no electors within this new district. It is proposed that future electors, if any, will vote at Inchinnan Primary School for UK Parliamentary Elections and at Tweedie Hall for Scottish Parliamentary and Local Government Elections. Former polling district NS02 is now in the Paisley and Renfrewshire South Constituency and is renamed SS18. Former polling district NS03 requires to be split. The majority of district is now in the now in the Paisley and Renfrewshire

South Constituency and is renamed SS19. The remainder of the former district is now in the Inverclyde and Renfrewshire West constituency and that part is numbered IS01. There are currently 12 electors in this district. It is proposed that those electors will vote at Cargill Hall for UK Parliamentary Elections and at Brookfield Village Hall for Scottish Parliamentary and Local Government Elections. Former polling district NS04 is now in the Inverclyde and Renfrewshire West constituency and the district is numbered IS02.

- 3.20 There are a number of changes in Ward 11. Former polling district NN15 requires to be split. The majority of district is now in the Inverclyde and Renfrewshire West constituency and that part is numbered IN04. The remaining part of previous district remains in the Paisley and Renfrewshire North Constituency. There are currently 7 electors in this district and it is proposed that they will now vote at Langbank Village Hall. Former polling district NN16 requires to be split. The majority of district remains within the Paisley and Renfrewshire North Constituency. The remaining part of previous district is now in the Inverclyde and Renfrewshire West constituency and that part is numbered IN06. There are currently 2 electors in this district and it is proposed that they will now vote at Cargill Hall. Former polling district SN01 is now in the Inverclyde and Renfrewshire West constituency and is renumbered IN05.
- 3.21 In terms of the statutory review, the Returning Officer is required to comment on the proposals. Although the location of the proposed polling districts and polling places are the responsibility of the local authority, the number and location of the polling stations within the polling places is the responsibility of the Returning Officer, and it is recommended by the Electoral Commission that the review process be undertaken in a joint manner in recognition of the fact that, although the Returning Officer is an officer of the local authority, it is a distinct role and the responsibility for conducting the review rests with the local authority. Accordingly, the proposals presented here represent the joint view of the officers and the Returning Officer.
- 3.22 Following approval of the proposals, further public notice will be given of the conclusion of the review and the final proposals adopted.
- 3.23 In conclusion therefore it is recommended that the polling places and polling stations instanced in Appendix 3 to this report be approved.
- 3.24 It should also be noted that, in seeking final approval of the polling arrangements in December 2023 it will be proposed that the approval extends to the adoption of these arrangements for any election called thereafter until the next review and, in accordance with normal practice, delegated authority will be sought for the Chief Executive to alter or amend any polling place if an approved place becomes unavailable or unviable, e.g. through fire, flood, pandemic or otherwise.

Implications of the Report

- 1 Financial none.
- 2 HR & Organisational Development none
- 3 Community/Council Planning none
- 4 Legal none
- 5 Property/Assets the current Polling Plan involves the use of various council properties and consultation will take place with the appropriate officers as part of review.
- 6 Information Technology none
- 7. Equality & Human Rights -
- (a) The Recommendations contained within this report have been assessed in relation to their impact on equalities and human rights. No negative impacts on equality groups or potential for infringement of individuals' human rights have been identified arising from the recommendations contained in the report. If required following implementation, the actual impact of the recommendations and the mitigating actions will be reviewed and monitored, and the results of the assessment will be published on the Council's website.
- 8. Health & Safety the premises currently used as polling places have been inspected and appropriate arrangements and/or adaptations have been made as necessary to obviate risk to staff and voters.
- 9. Procurement none
- 10. Risk n/a
- 11. Privacy Impact none
- 12. Cosla Policy Position none

Author: Dave Low Democratic Services Manager 0141 487 1118 David.low@renfrewshire.gov.uk

Changes to Polling Districts & Places by Ward - Appendix 1

| kisting Polling District Reference Existing Polling Place | Proposed Polling District Reference Proposed Polling Place | Comments |
|---|--|----------|
|---|--|----------|

Ward 1 - Renfrew North and Braehead

| NN01 | Renfrew Town Hall & Museum, Renfrew Cross, Renfrew, PA4 8PF | NN01 | Renfrew Town Hall & Museum, Renfrew Cross, Renfrew, PA4 8PF | No change |
|------|--|------|--|-----------|
| NN02 | Kirklandneuk Community Centre, Ness Road, Renfrew, PA4 9DE | NN02 | Kirklandneuk Community Centre, Ness Road, Renfrew, PA4 9DE | No change |
| NN03 | IXPE | NNU3 | Renfrew Town Hall & Museum, Renfrew Cross, Renfrew, PA4 8PF | |
| | McMaster Centre, Robertson Park, Donaldson Drive, Renfrew, PA4 8LX | | McMaster Centre, Robertson Park, Donaldson Drive, Renfrew, PA4 8LX | No change |
| NN05 | King George V Sports Pavilion, Dean Park Road, Renfrew, PA4 0AN | NN05 | King George V Sports Pavilion, Dean Park Road, Renfrew, PA4 0AN | No change |
| NN06 | St James' Primary School, 10 Brown Street, Renfrew, PA4 8HL | NN06 | St James' Primary School, 10 Brown Street, Renfrew, PA4 8HL | No change |

Ward 2 - Renfrew South and Gallowhill

| NN07 | Gallowhill Community Centre, 210 Netherhill Road, Paisley, PA3 4SF | NN07 | Gallowhill Community Centre, 210 Netherhill Road, Paisley, PA3 4SF | No change |
|------|--|------|--|-----------|
| NN08 | Glynhill Hotel, 169 Paisley Road, Renfrew, PA4 8XB | NN08 | Glynhill Hotel, 169 Paisley Road, Renfrew, PA4 8XB | No change |
| NN09 | Arkleston Primary School, 125 Cockels Loan, Renfrew, PA4 0EL | NN09 | Arkleston Primary School, 125 Cockels Loan, Renfrew, PA4 0EL | No change |
| NN10 | Newmains Primary School, 8a Lang Avenue, Renfrew, PA4 0DA | NN10 | Newmains Primary School, 8a Lang Avenue, Renfrew, PA4 0DA | No change |
| NN11 | St James' Primary School, 10 Brown Street, Renfrew, PA4 8HL | | St James' Primary School, 10 Brown Street, Renfrew, PA4 8HL | No change |
| NN12 | St Catherine's Primary School, 28a Brabloch Crescent, Paisley, PA3 4RG | NN12 | St Catherine's Primary School, 28a Brabloch Crescent, Paisley, PA3 4RG | No change |

Ward 3 - Paisley Northeast and Ralston

| NP01 | Williamsburgh Primary School, Lacy Street, Paisley, PA1 1QF | NP01 | Williamsburgh Primary School, Lacy Street, Paisley, PA1 1QF | No change |
|------|--|------|--|--|
| NP02 | Ralston Community Sports Centre, Penilee Road, Paisley PA1 1AX | NP02 | Ralston Community Sports Centre, Penilee Road, Paisley PA1 1AX | No change |
| NP03 | Ralston Community Centre, 6 Allanton Avenue, Paisley PA1 3BL | NP03 | | No change |
| SP01 | Williamsburgh Primary School, Lacy Street, Paisley, PA1 1QF | NP08 | Williamsburgh Primary School, Lacy Street, Paisley, PA1 1QF | District now in Paisley & Renfrewshire North Constituency and renamed NP08. Electors will continue to vote at Williamsburgh Primary School. (Map 11) |

| Existing Polling District Reference Existing Polling Place Proposed Polling District Reference Proposed Polling Place Comments |
|--|
|--|

Ward 4 - Paisley Northwest

| NN13 | Beechwood Community Centre, 26 Shortroods Road, Paisley, PA3 2NT | NN13 | Beechwood Community Centre, 26 Shortroods Road, Paisley, PA3 2NT | No change |
|------|---|------|---|--|
| NP04 | Beechwood Community Centre, 26 Shortroods Road, Paisley, PA3 2NT | NP04 | Beechwood Community Centre, 26 Shortroods Road, Paisley, PA3 2NT | No change |
| NP05 | Disability Resource Centre, Love Street, Paisley, PA3 2EA | NP05 | Disability Resource Centre, Love Street, Paisley, PA3 2EA | No change |
| NP06 | St Ninian's Church (St Ninian's Centre), 85 Blackstoun Road, Paisley, PA3 1NR | NP06 | Tannahill Centre, 76 Blackstoun Road, Paisley PA3 1NT | The previous polling plan assigned this district to St Ninian's Church but electors have voted at the Tannahill Centre for the previous two elections due to the church becoming unavailable. District now assigned to the Tannahill Centre. |
| SP02 | Martyrs Church Hall, King Street, Paisley, PA1 2LS | SP02 | Martyrs Church Hall, King Street, Paisley, PA1 2LS | No change |
| SP03 | St Mary's Primary School, 4 Maxwellton Road, Paisley, PA1 2RJ | SP03 | St Mary's Primary School, 4 Maxwellton Road, Paisley, PA1 2RJ | No change |
| SP04 | St Charles Church Hall, 5 Union Street, Paisley, PA2 6DU | SP04 | St Charles Church Hall, 5 Union Street, Paisley, PA2 6DU | No change |
| SP05 | | NP07 | Tannahill Centre, 76 Blackstoun Road, Paisley PA3 1NT | Majority of district now in Paisley & Renfrewshire North Constituency and renamed NP07. See comment for district NP06 above regarding St Ninian's Church. (Map 12) |
| | St Ninian's Church (St Ninian's Centre), 85 Blackstoun Road, Paisley, PA3 1NR | SP06 | West End Community Centre, 5A Underwood Lane, Paisley, PA1 2SL Rema Road Renfr amal vote a (Map | Remainder of district, between Greenhill Road and Well Street, still in Paisley & Renfrewshire South Constituency and is amalgamated with SP06. Electors will now vote at the West End Community Centre. (Map 12). |
| SP06 | West End Community Centre, 5A Underwood Lane, Paisley, PA1 2SL | SP06 | West End Community Centre, 5A Underwood Lane, Paisley, PA1 2SL | District does not change boundary or name. Takes part of previous SP05 district as detailed above. (Map 13) |

Ward 5 - Paisley East and Central

| SP07 | St Andrew's Academy, 125 Barrhead Road, Paisley, PA2 7LG | SP07 | St Andrew's Academy, 125 Barrhead Road, Paisley, PA2 7LG | No change |
|------|---|------|---|---|
| SP08 | Hunterhill Community Centre, Blackford Road, Paisley,PA2 7EN | SP08 | Hunterhill Community Centre, Blackford Road, Paisley,PA2 7EN | No change |
| SP09 | Paisley Marriage Suite, Renfrewshire House, Cotton Street, Paisley, PA1 1BU | SP09 | Paisley Marriage Suite, Renfrewshire House, Cotton Street, Paisley, PA1 1BU | , No change |
| SP10 | Todholm Primary School, 260 Lochfield Road, Paisley, PA2 7JE | SP10 | Todholm Primary School, 260 Lochfield Road, Paisley, PA2 7JE | No change |
| SP11 | South End Action Centre, Stock Street, Paisley PA2 6NL | SP11 | South End Action Centre, Stock Street, Paisley PA2 6NL | No change |
| | | SP12 | Williamsburgh Primary School, Lacy Street, Paisley, PA1 1QF | Majority of district remains unchanged. Electors continue to vote at Williamsburgh Primary School. |
| SP12 | Williamsburgh Primary School, Lacy Street, Paisley, PA1 1QF | NP09 | Disability Resource Centre/ Paisley Marriage Suite | New polling district created (0 current electors) named NP09. Electors, if any in the future, will vote at the Disability Resource Centre for UK Parliamentary Elections and at Paisley Marriage Suite for Scottish Parliamentary and Local Government Elections. (Maps 14/14(a)) |

| Existing Polling District Reference | Existing Polling Place | Proposed Polling District Reference | Proposed Polling Place | Comments |
|--|------------------------|-------------------------------------|------------------------|----------|
|--|------------------------|-------------------------------------|------------------------|----------|

Ward 6 - Paisley Southeast

| SP13 | Glenburn Community Centre, 30 Fairway Avenue, Paisley, PA2 8DX | SP13 | Glenburn Community Centre, 30 Fairway Avenue, Paisley, PA2 8DX | No change |
|------|---|------|---|-----------|
| SP14 | Glenburn Resource Centre, 19 Donaldswood Road, Paisley, PA2 8EA | SP14 | Glenburn Resource Centre, 19 Donaldswood Road, Paisley, PA2 8EA | No change |
| SP15 | Bushes Primary School, , Grampian Avenue, Paisley PA2 8DW | SP15 | Bushes Primary School, , Grampian Avenue, Paisley PA2 8DW | No change |
| SP16 | South Parish Church, 123 Rowan Street, Paisley, PA2 6RZ | SP16 | South Parish Church, 123 Rowan Street, Paisley, PA2 6RZ | No change |
| SP17 | St Charles Church Hall, 5 Union Street, Paisley, PA2 6DU | SP17 | St Charles Church Hall, 5 Union Street, Paisley, PA2 6DU | No change |

Ward 7 - Paisley Southwest

| SP18 | Brediland Community Centre, 30 Cardell Road, Paisley, PA2 9AF | SP18 | Brediland Community Centre, 30 Cardell Road, Paisley, PA2 9AF | No change |
|------|---|------|---|-----------|
| SP19 | Brediland Primary School, Achray Drive, Paisley PA2 9DJ | SP19 | Brediland Primary School, Achray Drive, Paisley PA2 9DJ | No change |
| SP20 | Foxbar Rivers Community Building, Spey Avenue, Paisley, PA2 0PA | SP20 | Foxbar Rivers Community Building, Spey Avenue, Paisley, PA2 0PA | No change |
| SP21 | Heriot Primary School, 10 Heriot Avenue, Paisley PA2 0DS | SP21 | Heriot Primary School, 10 Heriot Avenue, Paisley PA2 0DS | No change |
| SP22 | Foxbar Community Centre, 30 Amochrie Road, Paisley PA2 0LB | SP22 | Foxbar Community Centre, 30 Amochrie Road, Paisley PA2 0LB | No change |
| SP23 | Langcraigs Primary School, 245 Glenfield Road, Paisley PA2 8QE | SP23 | Langcraigs Primary School, 245 Glenfield Road, Paisley PA2 8QE | No change |

Ward 8 - Johnstone South and Elderslie

| NP07 | Elderslie Village Hall, Stoddard Square, Elderslie, PA5 9AS | SP01 | Elderslie Village Hall, Stoddard Square, Elderslie, PA5 9AS | District now in Paisley & Renfrewshire South Constituency and renamed SP01. The previous polling plan assigned this district to Elderslie Village Hall but electors have voted at Wallace Primary School for the previous two elections due to the |
|------|---|------|---|--|
| | | | | Covid-19 restrictions. Electors will revert to Elderslie Village Hall. (Map 4) |
| NP08 | St Ninian's Church (St Ninian's Centre), 85 Blackstoun Road, Paisley, PA3 1NR | SP05 | Tannahill Centre, 76 Blackstoun Road, Paisley PA3 1NT | District now in Paisley & Renfrewshire South Constituency and renamed SP05. See comment for district NP06 above regarding St Ninian's Church. (Map 5) |
| SS01 | | SS01 | Elderslie Village Hall, Stoddard Square, Elderslie, PA5 9AS | No change to district name or boundary. See comment for new SP01 district above regarding Elderslie Village Hall. |
| SS02 | Johnstone Castle Community Centre, Pine Crescent, Johnstone PA5 0BX | SS02 | Johnstone Castle Community Centre, Pine Crescent, Johnstone PA5 0BX | No change |
| SS03 | St David's Primary School, West Johnstone Shared Campus, Beith Road, Johnstone, PA5 0BB | SS03 | St David's Primary School, West Johnstone Shared Campus, Beith Road, Johnstone, PA5 0BB | No change |
| SS04 | Cochrane Castle Community Centre, 1 Burns Drive, Johnstone PA5 0HJ | SS04 | Cochrane Castle Community Centre, 1 Burns Drive, Johnstone PA5 0HJ | No change |
| SS05 | Fordbank Primary School, 23B Teviot Terrace, Johnstone PA5 0NP | SS05 | Fordbank Primary School, 23B Teviot Terrace, Johnstone PA5 0NP | No change |
| SS06 | Spateston Bowling Club, Spateston Road, Johnstone PA5 0SX | SS06 | Spateston Bowling Club, Spateston Road, Johnstone PA5 0SX | No change |
| SS07 | Thorn Primary School, 4A Thorn Brae, Johnstone PA5 8HE | SS07 | Thorn Primary School, 4A Thorn Brae, Johnstone PA5 8HE | No change |

| Existing Polling District Reference Existing Polling Place | Proposed Polling District Reference Proposed Polling Place | Comments |
|--|--|----------|
|--|--|----------|

Ward 9 - Johnstone North, Kilbarchan, Howwood and Lochwinnoch

| SS08 | Howwood Village Hall, 10 Station Road, Howwood PA9 1BB | SS08 | Howwood Village Hall, 10 Station Road, Howwood PA9 1BB | No change |
|------|--|------|--|-----------|
| SS09 | St Margaret's Church Hall, 49 Graham Street, Johnstone PA5 8RA | SS09 | St Margaret's Church Hall, 49 Graham Street, Johnstone PA5 8RA | No change |
| SS10 | Johnstone Town Hall, 25 Church St, Johnstone PA5 8EG | SS10 | Johnstone Town Hall, 25 Church St, Johnstone PA5 8EG | No change |
| SS11 | Thorn Primary School, 4A Thorn Brae, Johnstone PA5 8HE | SS11 | Thorn Primary School, 4A Thorn Brae, Johnstone PA5 8HE | No change |
| SS12 | McKillop Institute, 2 Main Street, Lochwinnoch PA12 4AJ | SS12 | McKillop Institute, 2 Main Street, Lochwinnoch PA12 4AJ | No change |
| SS13 | Kilbarchan Scout Hall, Barn Green, Kilbarchan PA10 2HG | SS13 | Kilbarchan Scout Hall, Barn Green, Kilbarchan PA10 2HG | No change |

Ward 10 - Houston, Crosslee and Linwood

| NN14 | Houston and Killellan Church Halls, Main Street, Houston | IN03 | Houston and Killellan Church Halls, Main Street, Houston | Majority of district now in Inverclyde & Renfrewshire West constituency. District renamed IN03 and will be administered by Inverclyde for UK Parliamentary Elections. Electors will continue to vote at Houston and Killellan Church Hall (Map 1) |
|------|---|------|--|--|
| | | NN14 | Inchinnan Primary School, 96 Old Greenock Road, Inchinnan/ Houston and Killellan Church Halls, Main Street, Houston | Remaining part of previous district is still in Paisley & Renfrewshire North Constituency. Electors (currently 31) will vote at Inchinnan Primary School for UK Parliamentary Elections and at Houston and Killellan Church Halls for Scottish Parliamentary and Local Government Elections. (Map 1) |
| NS01 | Tweedie Hall, Ardlamont Square, Linwood PA3 3DE | SS17 | Tweedie Hall, Ardlamont Square, Linwood PA3 3DE | Majority of district now in Paisley & Renfrewshire South constituency. District renamed SS17. Electors will continue to vote at Tweedie Hall (Map 6) |
| | | NS05 | Inchinnan Primary School, 96 Old Greenock Road, Inchinnan/ Tweedie Hall, Ardlamont Square, Linwood PA3 3DE | New district created in the Paisley & Renfrewshire North Constituency named NS05 (currently 0 electors). Future electors, if any, will vote at Inchinnan Primary School for UK Parliamentary Elections and at Tweedie Hall for Scottish Parliamentary and Local Government Elections. (Map 6) |
| NS02 | Linwood Parish Church, Blackwood Ave, Linwood, Paisley PA3 3JX | SS18 | Our Lady of Peace Primary School, Erskinefauld Road, Linwood PA3 3PR | District now in Paisley & Renfrewshire South Constituency and renamed SS18. The previous polling plan assigned this district to Linwood Parish Church but electors voted at Our Lady of Peace Primary School for the previous election due to the church becoming unavailable. District now assigned to Our Lady of Peace. (Map 7) |

| Existing Polling District Reference | Existing Polling Place | Proposed Polling District Reference | Proposed Polling Place | Comments |
|--|--|-------------------------------------|---|--|
| | | SS19 | Brookileid Village Hall, 45 Woodside Road, Brookileid PA5 80B | Majority of district moves to Paisley & Renfrewshire South Constituency and will be renamed SS19. Electors will continue to vote at Brookfield Village Hall. (Map 8) |
| NS03 | Brookfield Village Hall, 45 Woodside Road, Brookfield PA5 8UB | IS01 | Cargill Hall, Lintwhite Crescent, Bridge of Weir PA11 3LJ/ Brookfield Village Hall, 45 Woodside Road, Brookfield PA5 8UB | New district created in the Inverclyde & Renfrewshire West Constituency named ISO1. The district will be administered by Inverclyde for UK Parliamentary Elections. Electors (currently 12) to vote at Cargill Hall for UK Parliamentary Elections and at Brookfield Village Hall for Scottish Parliamentary and Local Government Elections. (Map 8) |
| NS04 | Houston and Killellan Church Halls, Main Street, Houston | IS02 | | District now in the Inverclyde & Renfrewshire West constituency and renamed IS02 and will be administered by Inverclyde for UK Parliamentary Elections. Electors will continue to vote at Houston and Killellan Church Halls. (Map 9) |
| SS14 | Linwood Parish Church, Blackwood Ave, Linwood, Paisley PA3 3JX | SS14 | Our Lady of Peace Primary School, Erskinefauld Road, Linwood PA3 3PR | Change of polling place - no current electors. See comment for district SS18 above regarding Linwood Parish Church. |
| SS15 | Brookfield Village Hall, 43 Woodside Rd, Brookfield, Johnstone PA5 8UB | SS15 | Brookfield Village Hall, 43 Woodside Rd, Brookfield, Johnstone PA5 8UB | No change |
| SS16 | Brookfield Village Hall, 43 Woodside Rd, Brookfield, Johnstone PA5 8UB | SS16 | Brookfield Village Hall, 43 Woodside Rd, Brookfield, Johnstone PA58UB | No change |

| Existing Polling District Reference Existing Polling Place | Proposed Polling District Reference Proposed Polling Place | Comments |
|--|--|----------|
|--|--|----------|

Ward 11 - Bishopton, Bridge of Weir and Langbank

| NN15 | Cargill Hall, Lintwhite Crescent, Bridge of Weir PA11 3LJ | IN04 | Cargill Hall, Lintwhite Crescent, Bridge of Weir PA11 3LJ | Majority of district now in Inverclyde and Renfrewshire West constituency. District renamed IN04 and will be administered by Inverclyde for UK Parliamentary Elections. Electors will continue to vote at Cargill Hall. (Map 2) |
|------|--|------|---|---|
| | | NN15 | Langbank Village Centre, Middlepenny Road, Langbank, PA14 6XB | will now vote at Langbank Village Centre. (Map 2) |
| | Langbank Village Centre, Middlepenny Road, Langbank, PA14 6XB | NN16 | Langbank Village Centre, Middlepenny Road, Langbank, PA14 6XB | Majority of district will remain unchanged and continue to vote at Langbank Village Centre. (Map 3) |
| NN16 | | IN06 | Cargill Hall, Lintwhite Crescent, Bridge of Weir PA11 3LJ | Part of district now in Inverclyde and Renfrewshire West constituency (2 current electors). New district called IN06 created which will be administered by Inverclyde for UK Parliamentary Elections. Electors will vote at Cargill Hall (Map 3) |
| NN17 | Dargavel Primary School, Arrochar Drive, Bishopton, PA7 5HP | NN17 | Dargavel Primary School, Arrochar Drive, Bishopton, PA7 5HP | No change |
| NN18 | Bishopton Community Centre, Gledstane Rd, Bishopton PA7 5AU | NN18 | Bishopton Community Centre, Gledstane Rd, Bishopton PA7 5AU | No change |
| NN19 | Bishopton Community Centre, Gledstane Rd, Bishopton PA7 5AU | NN19 | Bishopton Community Centre, Gledstane Rd, Bishopton PA7 5AU | No change |
| SN01 | Cargill Hall, Lintwhite Crescent, Bridge of Weir PA11 3LJ | IN05 | Cargill Hall, Lintwhite Crescent, Bridge of Weir PA11 3LJ | District now in Inverclyde & Renfrewshire West constituency and renamed IN05 and will be administered by Inverclyde for UK Parliamentary Elections. Electors will continue to vote at Cargill Hall. (Map 10) |

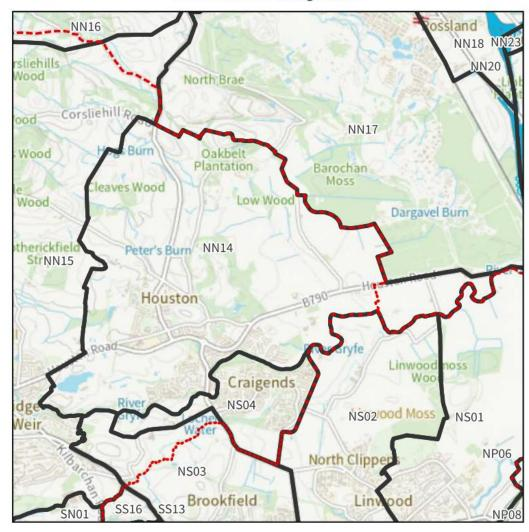
Ward 12 - Erskine and Inchinnan

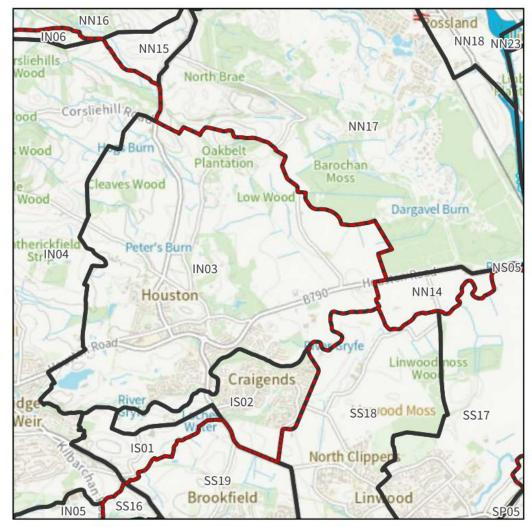
| INNZO | Inchinnan Primary School, 96 Old Greenock Road, Inchinnan PA4 9PH | NN20 | Inchinnan Primary School, 96 Old Greenock Road, Inchinnan PA4 9PH | No change |
|-------|---|------|--|-----------|
| NN21 | Erskine Baptist Church, Park Hill, Erskine PA8 7HE | NN21 | Erskine Baptist Church, Park Hill, Erskine PA8 7HE | No change |
| NN22 | St Anne's Primary School, 97 Park Drive, Erskine PA8 7AL | NN22 | St Anne's Primary School, 97 Park Drive, Erskine PA8 7AL | No change |
| NN23 | Bargarran Primary School, 4 Barrhill Road, Erskine PA8 6BX | NN23 | Bargarran Primary School, 4 Barrhill Road, Erskine PA8 6BX | No change |

Westminster Constituencies 2023 - Changes to Polling Districts

| District on Previous Polling Plan | Changes for New Plan | Maps |
|---|--|-----------------|
| NN14 | Part of the district becomes the new IN03 The remainder of the district stays in NN14 | Map 1 |
| NN15 | Part of the district becomes the new IN04 The remainder of the district stays in NN15 | Map 2 |
| NN16 | Part of the district becomes the new IN06 The remainder of the district stays in NN16 | Map 3 |
| NP07 | All of district now forms new SP01 | Map 4 |
| NP08 | All of district now forms new SP05 | Map 5 |
| NS01 | Part of district now forms new SS17 Remainder of district now forms new NS05 | |
| NS02 | All of district now forms new SS18 | Map 7 |
| NS03 | Part of the district becomes the new SS19 Part of the district becomes the new IS01 | Map 8 |
| NS04 | All of district now forms new IS02 | Map 9 |
| SN01 | All of district now forms new IN05 | Map 10 |
| SP01 | All of district now forms new NP08 | Map 11 |
| SP05 | Part of district now forms new NP07 Remaining part of district amalgamated into SP06 | Map 12 |
| SP06 | Takes part of previous SP05, as above | Map 13 |
| SP12 | Part of the district now forms NP09 Remaining part of the district stays in SP12 | Map 14/14(a) |

2023 Revised Electoral Arrangements





Westminster Constituencies 2023 Review
Polling Districts 2019

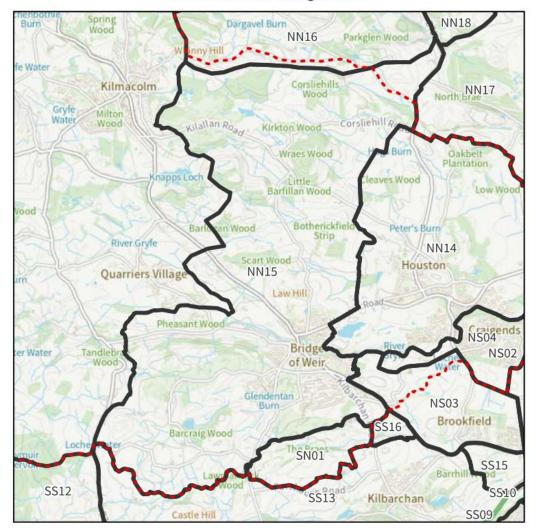
Westminster Constituencies 2023 Review
Polling Districts November 2023

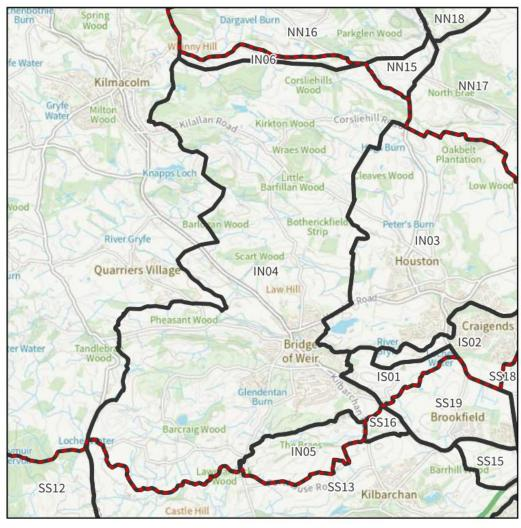
Description of Amendments:

Polling District: NN14
Part of the district becomes the new IN03
The remainder of the district remains in NN14

2019 Electoral Arrangements

2023 Revised Electoral Arrangements





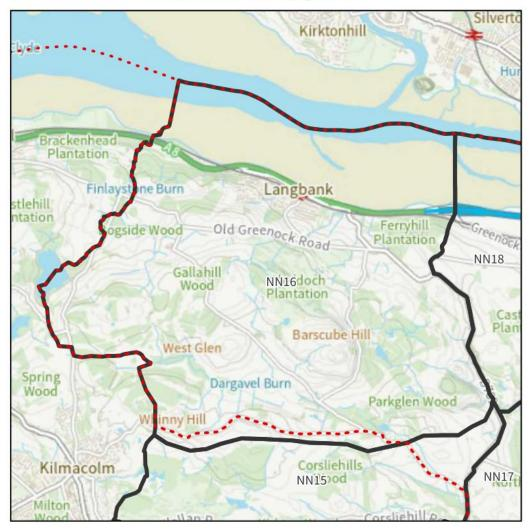
Westminster Constituencies 2023 Review
Polling Districts 2019

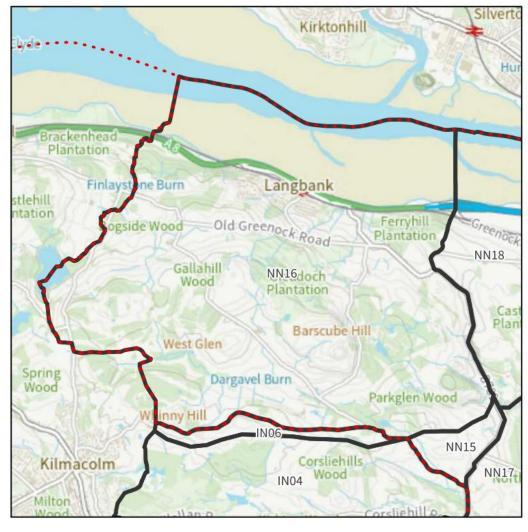
Westminster Constituencies 2023 Review
Polling Districts November 2023

Description of Amendments:

Polling District: NN15
Part of the district becomes the new IN04
The remainder of the district remains in NN15

2023 Revised Electoral Arrangements





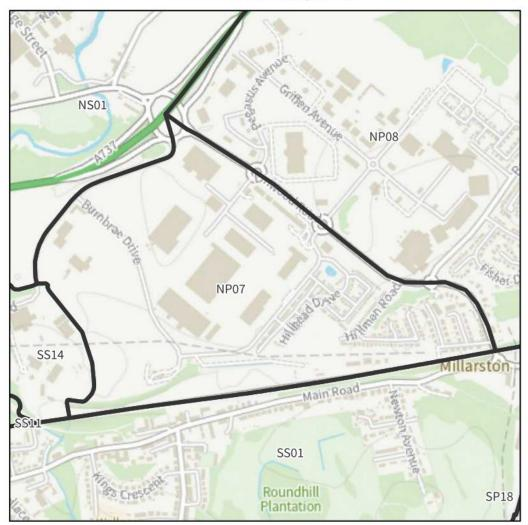
Westminster Constituencies 2023 Review
Polling Districts 2019

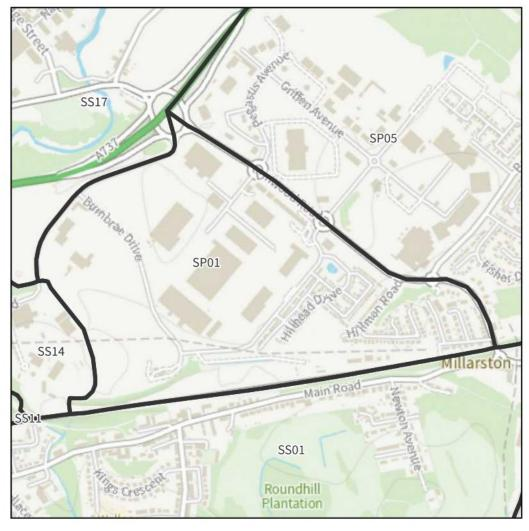
Westminster Constituencies 2023 Review
Polling Districts November 2023

Description of Amendments:

Polling District: NN16
Part of the district becomes the new IN06
The remainder of the district remains in NN16

2019 Electoral Arrangements





Westminster Constituencies 2023 Review
Polling Districts 2019

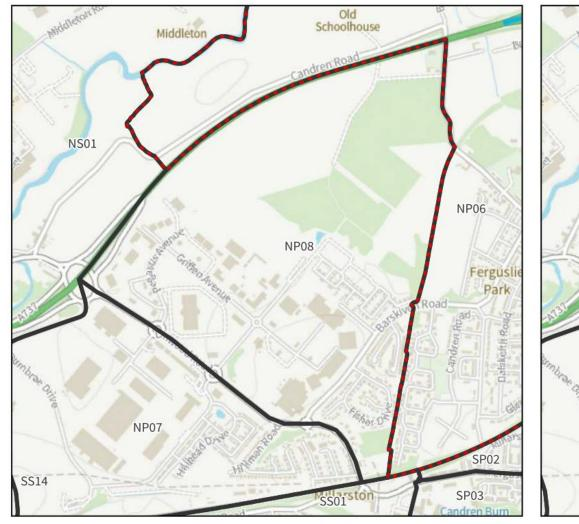
Westminster Constituencies 2023 Review
Polling Districts November 2023

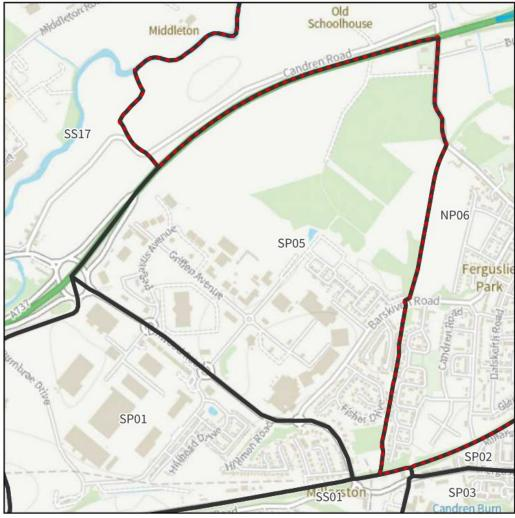
Description of Amendments: Polling District: NP07

All of district now forms new SP01

2019 Electoral Arrangements

2023 Revised Electoral Arrangements





Westminster Constituencies 2023 Review
Polling Districts 2019

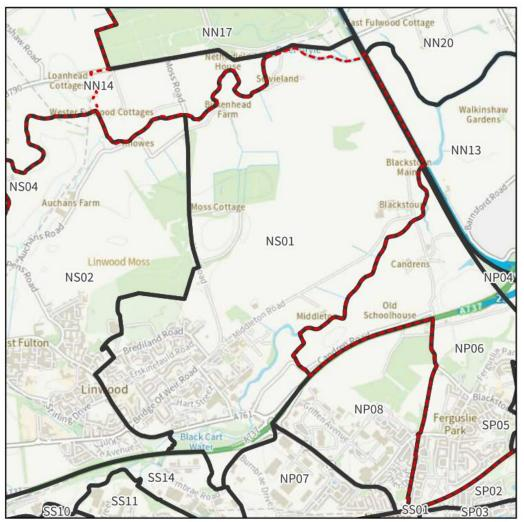
Westminster Constituencies 2023 Review
Polling Districts November 2023

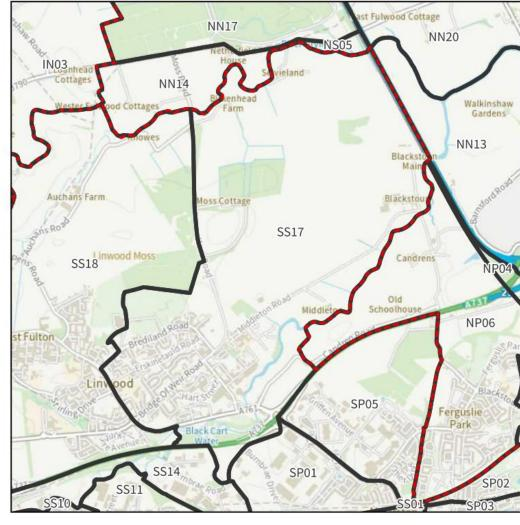
Description of Amendments: Polling District : NP08

All of district now forms new SP05

2023 Revised Electoral Arrangements

2019 Electoral Arrangements





Westminster Constituencies 2023 Review
Polling Districts 2019

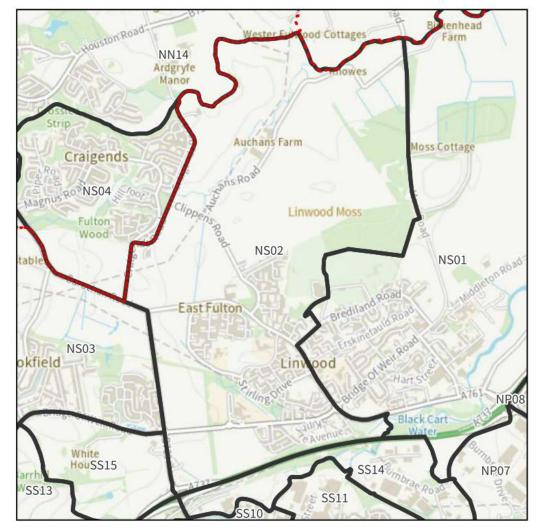
Westminster Constituencies 2023 Review
Polling Districts November 2023

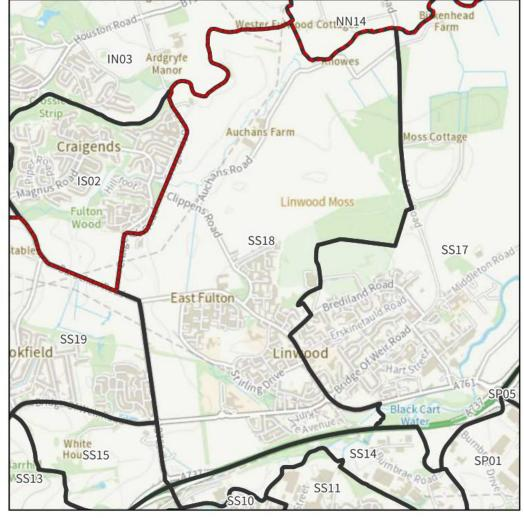
Description of Amendments:

Polling District : NS01 Part of district now forms new SS17 Remainder of district now forms new NS05

2019 Electoral Arrangements

2023 Revised Electoral Arrangements



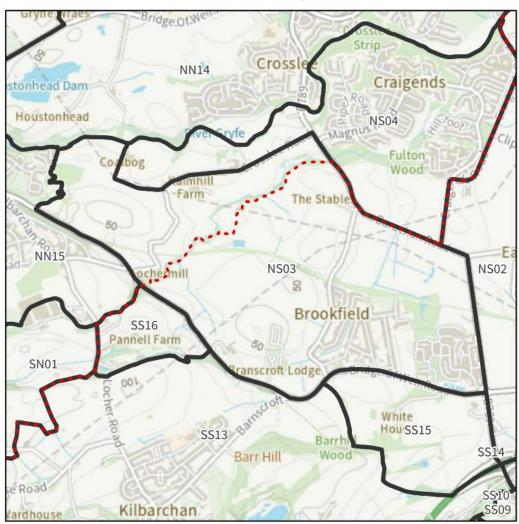


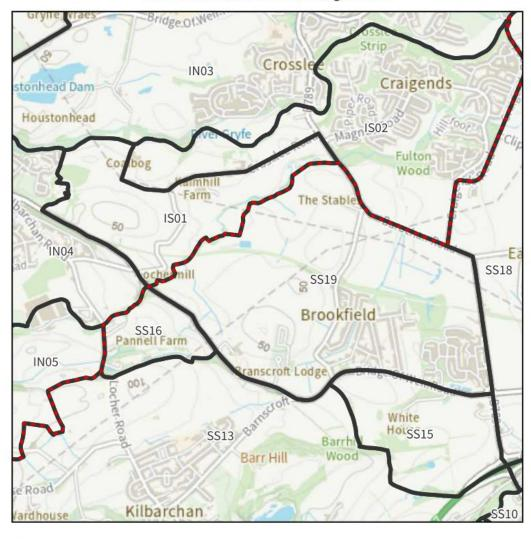
Westminster Constituencies 2023 Review
Polling Districts 2019

Westminster Constituencies 2023 Review
Polling Districts November 2023

Description of Amendments: Polling District : NS02

All of district now forms new SS18





Westminster Constituencies 2023 Review
Polling Districts 2019

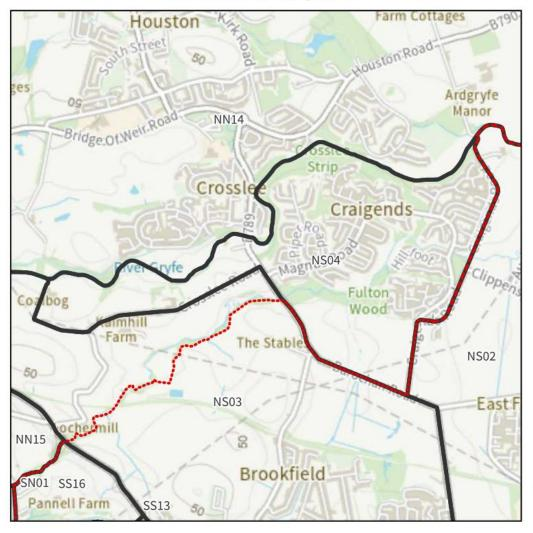
Description of Amendments: Polling District : NS03

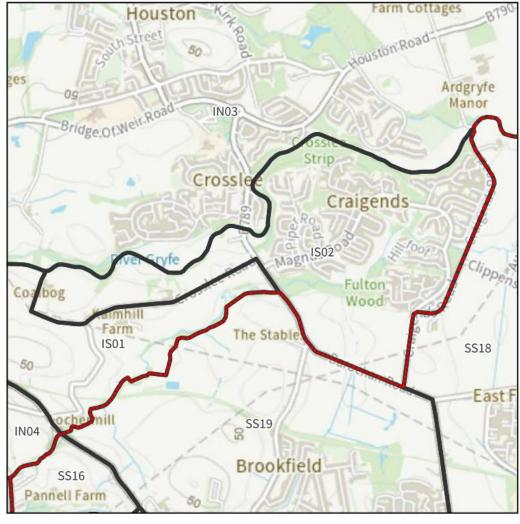
Part of the district becomes the new SS19 Part of the district becomes the new IS01

Westminster Constituencies 2023 Review

Polling Districts November 2023

0 0.3 0.6 1.2 Kilometres





Westminster Constituencies 2023 Review

Polling Districts 2019

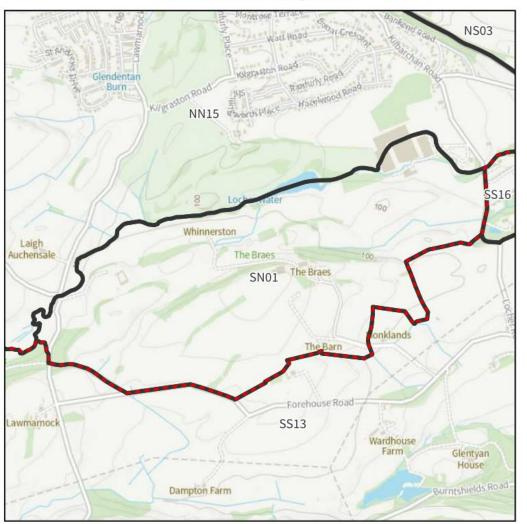
Westminster Constituencies 2023 Review

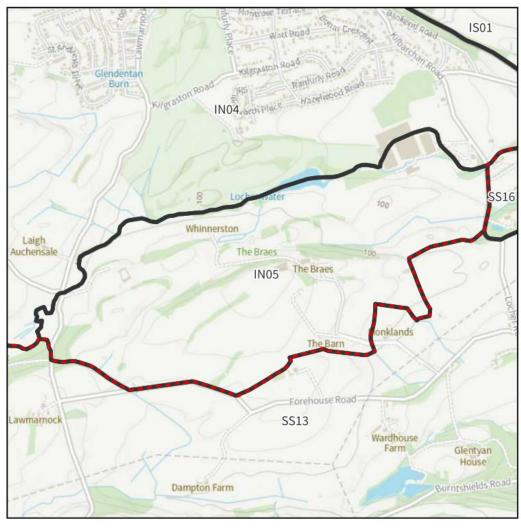
Polling Districts November 2023

Description of Amendments: Polling District: NS04

All of district now forms new IS02

2019 Electoral Arrangements 2023 Revised Electoral Arrangements



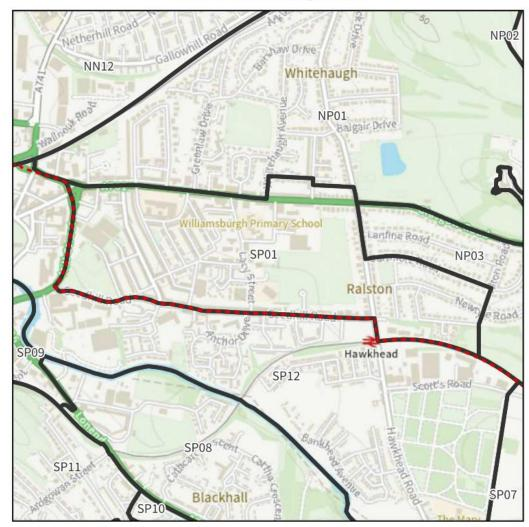


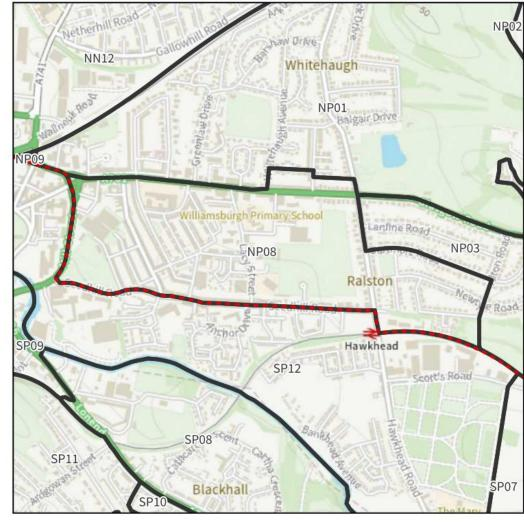
Westminster Constituencies 2023 Review
Polling Districts 2019

Westminster Constituencies 2023 Review
Polling Districts November 2023

Description of Amendments: Polling District: SN01

All of district now forms new IN05





Westminster Constituencies 2023 Review
Polling Districts 2019

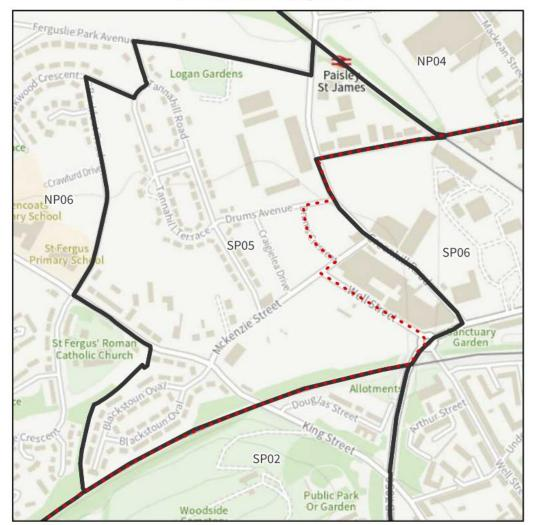
Westminster Constituencies 2023 Review
Polling Districts November 2023

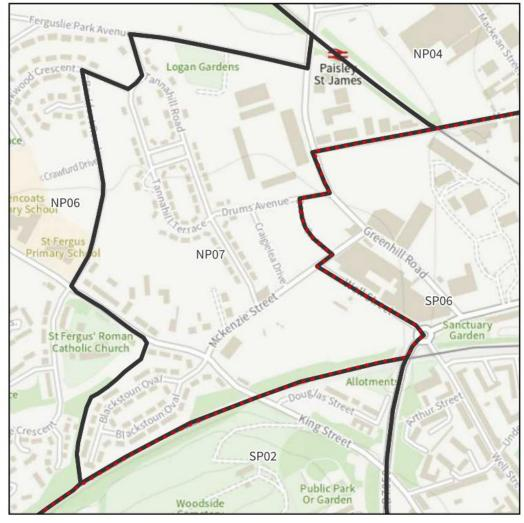
Description of Amendments: Polling District: SP01

All of district now forms new NP08

2019 Electoral Arrangements

2023 Revised Electoral Arrangements





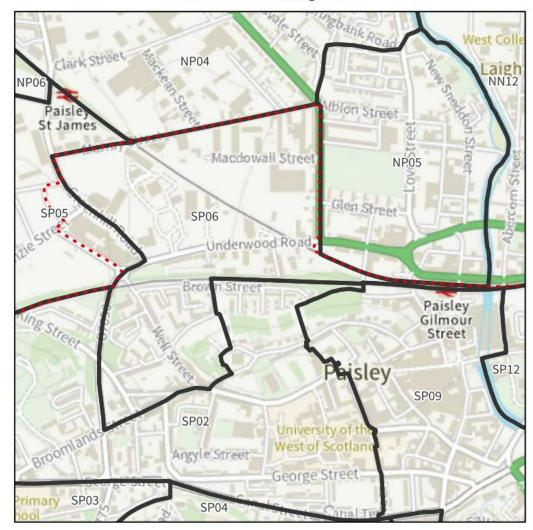
Westminster Constituencies 2023 Review
Polling Districts 2019

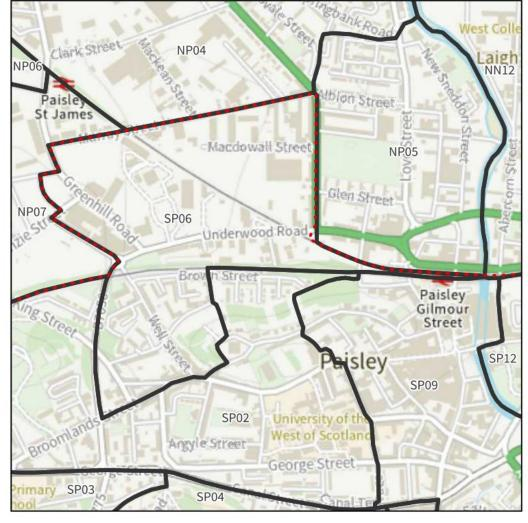
Westminster Constituencies 2023 Review
Polling Districts November 2023

Description of Amendments:

Polling District : SP05
Part of district now forms new NP07
Remaining part of district amalgamated into SP06

2023 Revised Electoral Arrangements





Westminster Constituencies 2023 Review
Polling Districts 2019

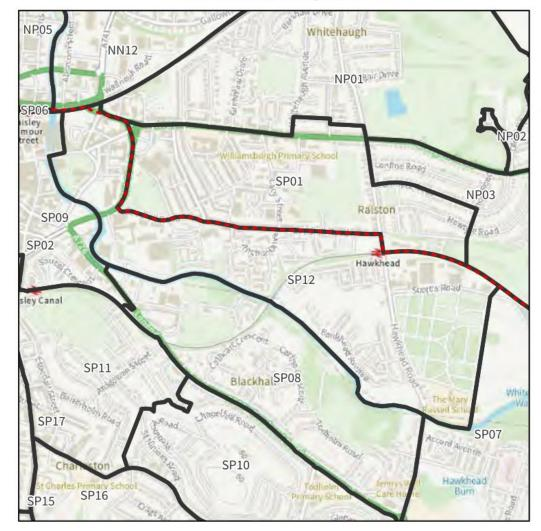
Westminster Constituencies 2023 Review
Polling Districts November 2023

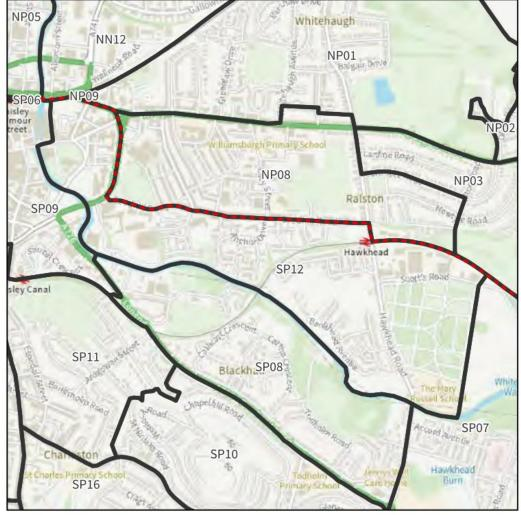
Description of Amendments: Polling District : SP06

Takes part of previous SP05, as above

2019 Electoral Arrangements

2023 Revised Electoral Arrangements





Westminster Constituencies 2023 Review
Polling Districts 2019

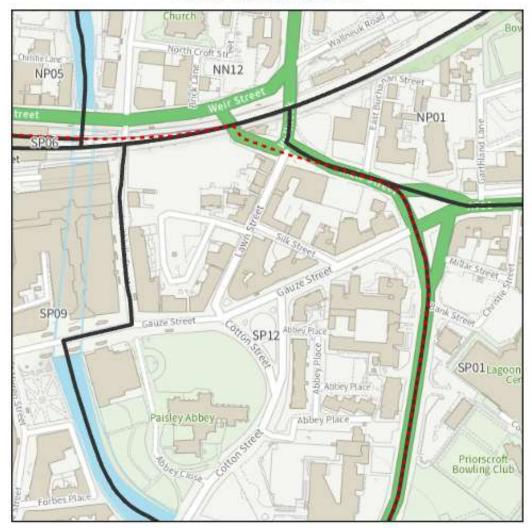
Westminster Constituencies 2023 Review
Polling Districts November 2023

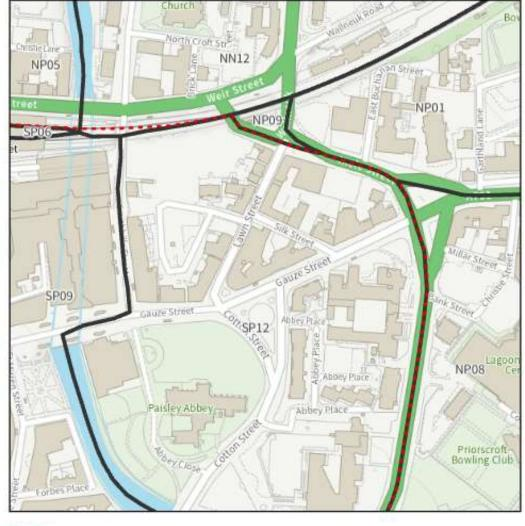
Description of Amendments: Polling District: SP12

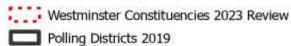
Part of the district becomes the new NP09

2019 Electoral Arrangements

2023 Revised Electoral Arrangements







Westminster Constituencies 2023 Review
Polling Districts November 2023

Description of Amendments: Polling District : SP12

Part of the district becomes the new NP09



FINAL POLLING PLAN

PAISLEY AND RENFREWSHIRE NORTH

| | | TAIGET AND REIN REWORKE | | - | |
|------------------|------------|---|--------------------------------------|------------------------|-------------------------------------|
| District Code | Place code | Place name | Estimated Stations for this district | Council Ward Number | Scottish Parliamentary Constituency |
| NN01 | RENTH | Renfrew Town Hall & Museum, Renfrew Cross, Renfrew, PA4 8PF | 2 | 1 | Renfrewshire North & West |
| NN02 | KIRKCC | Kirklandneuk Community Centre, Ness Road, Renfrew, PA4 9DE | 2 | 1 | Renfrewshire North & West |
| NN03 | RENTH | Renfrew Town Hall & Museum, Renfrew Cross, Renfrew, PA4 8PF | 4 | 1 | Renfrewshire North & West |
| NN04 | MCMAST | McMaster Centre, Robertson Park, Donaldson Drive, Renfrew, PA4 8LX | 3 | 1 | Renfrewshire North & West |
| NN05 | KINGGSP | King George V Sports Pavilion, Dean Park Road, Renfrew, PA4 0AN | 4 | 1 | Renfrewshire North & West |
| NN06 | STJAMES | St James' Primary School, 10 Brown Street, Renfrew, PA4 8HL | 2 | 1 | Renfrewshire North & West |
| NN07 | GALLWCC | Gallowhill Community Centre, 210 Netherhill Road, Paisley, PA3 4SF | 2 | 2 | Renfrewshire North & West |
| NN08 | GLYNHIL | Glynhill Hotel, 169 Paisley Road, Renfrew, PA4 8XB | 2 | 2 | Renfrewshire North & West |
| NN09 | ARKSPS | Arkleston Primary School, 125 Cockels Loan, Renfrew, PA4 0EL | 2 | 2 | Renfrewshire North & West |
| NN10 | NEWMAIN | Newmains Primary School, 8a Lang Avenue, Renfrew, PA4 0DA | 2 | 2 | Renfrewshire North & West |
| NN11 | STJAMES | St James' Primary School, 10 Brown Street, Renfrew, PA4 8HL | 1 | 2 | Renfrewshire North & West |
| NN12 | STCATH | St Catherine's Primary School, 28a Brabloch Crescent, Paisley, PA3 4RG | 2 | 2 | Renfrewshire North & West |
| NN13 | BEECH | Beechwood Community Centre, 26 Shortroods Road, Paisley, PA3 2NT | 1 | 4 | Renfrewshire North & West |
| NN14 | INCHPS | Inchinnan Primary School, 96 Old Greenock Road, Inchinnan PA4 9PH (Houston & Killellan Kirk Hall for Scottish Parliamentary and Local Government Elections) | 1 | 10 | Renfrewshire North & West |
| NN15 | LANGVC | Langbank Village Centre, Middlepenny Road, Langbank, PA14 6XB | 1 | 11 | Renfrewshire North & West |
| NN16 | LANGVC | Langbank Village Centre, Middlepenny Road, Langbank, PA14 6XB | 1 | 11 | Renfrewshire North & West |
| NN17 | DARPS | Dargavel Primary School, Arrochar Drive, Bishopton, PA7 5HP | 4 | 11 | Renfrewshire North & West |
| NN18 | BISHCC | Bishopton Community Centre, Gledstane Rd, Bishopton PA7 5AU | 6 | 11 | Renfrewshire North & West |
| NN19 | BISHCC | Bishopton Community Centre, Gledstane Rd, Bishopton PA7 5AU | 1 | 11 | Renfrewshire North & West |

| NN20 | INCHPS | Inchinnan Primary School, 96 Old Greenock Road, Inchinnan PA4 9PH | 2 | 12 | Renfrewshire North & West |
|------|-----------|--|---|----|---------------------------|
| NN21 | ERSKINEBC | Erskine Baptist Church, Park Hill, Erskine PA8 7HE | 3 | 12 | Renfrewshire North & West |
| NN22 | STANNE | St Anne's Primary School, 97 Park Drive, Erskine PA8 7AL | 5 | 12 | Renfrewshire North & West |
| NN23 | BARGAR | Bargarran Primary School, 4 Barrhill Road, Erskine PA8 6BX | 5 | 12 | Renfrewshire North & West |
| NP01 | WILLIAM | Williamsburgh Primary School, Lacy Street, Paisley, PA1 1QF | 3 | 3 | Paisley |
| NP02 | RSPORT | Ralston Community Sports Centre, Penilee Road, Paisley PA1 1AX | 2 | 3 | Paisley |
| NP03 | RCC | Ralston Community Centre, 6 Allanton Avenue, Paisley PA1 3BL | 2 | 3 | Paisley |
| NP04 | ВЕЕСН | Beechwood Community Centre, 26 Shortroods Road, Paisley, PA3 2NT | 3 | 4 | Paisley |
| NP05 | DRC | Disability Resource Centre, Love Street, Paisley, PA3 2EA | 1 | 4 | Paisley |
| NP06 | TANNAHILL | Tannahill Centre, 76 Blackstoun Road, Paisley PA3 1NT | 3 | 4 | Paisley |
| NP07 | TANNAHILL | Tannahill Centre, 76 Blackstoun Road, Paisley PA3 1NT | 1 | 4 | Paisley |
| NP08 | WILLIAM | Williamsburgh Primary School, Lacy Street, Paisley, PA1 1QF | 3 | 3 | Paisley |
| NP09 | DRC | Disability Resource Centre, Love Street, Paisley, PA3 2EA (Paisley Marriage Suite for Scottish Parliamentary and Local Government Elections) | 0 | 5 | Paisley |
| NS05 | INCHPS | Inchinnan Primary School, 96 Old Greenock Road, Inchinnan PA4 9PH (Tweedie Hall for Scottish Parliamentary and Local Government Elections) | 0 | 10 | Renfrewshire South |

| | PAISLEY AND RENFREWSHIRE SOUTH | | | | | | | |
|------------------|--------------------------------|---|--------------------------------------|------------------------|-------------------------------------|--|--|--|
| District Code | Place code | Place name | Estimated Stations for this district | Council Ward Number | Scottish Parliamentary Constituency | | | |
| SP01 | ELDERS | Elderslie Village Hall, Stoddard Square, Elderslie, PA5 9AS | 1 | 8 | Paisley | | | |
| SP02 | MARTYRS | Martyrs Church Hall, King Street, Paisley, PA1 2LS | 3 | 4 | Paisley | | | |
| SP03 | STMARYS | St Mary's Primary School, 4 Maxwellton Road, Paisley, PA1 2RJ | 2 | 4 | Paisley | | | |
| SP04 | CHARLES | St Charles Church Hall, 5 Union Street, Paisley, PA2 6DU | 2 | 4 | Paisley | | | |
| SP05 | TANNAHILL | Tannahill Centre, 76 Blackstoun Road, Paisley PA3 1NT | 1 | 8 | Paisley | | | |
| SP06 | WECC | West End Community Centre, 5A Underwood Lane, Paisley, PA1 2SL | 1 | 4 | Paisley | | | |
| SP07 | ANDREW | St Andrew's Academy, 125 Barrhead Road, Paisley, PA2 7LG | 2 | 5 | Paisley | | | |
| SP08 | HUNTER | Hunterhill Community Centre, Blackford Road, Paisley,PA2 7EN | 1 | 5 | Paisley | | | |
| SP09 | PAISMAR | Paisley Marriage Suite, Renfrewshire House, Cotton Street, Paisley, PA1 1BU | 2 | 5 | Paisley | | | |
| SP10 | TODPS | Todholm Primary School, 260 Lochfield Road, Paisley, PA2 7JE | 3 | 5 | Paisley | | | |
| SP11 | SEAC | South End Action Centre, Stock Street, Paisley PA2 6NL | 1 | 5 | Paisley | | | |
| SP12 | WILLIAM | Williamsburgh Primary School, Lacy Street, Paisley, PA1 1QF | 3 | 5 | Paisley | | | |
| SP13 | GLENCC | Glenburn Community Centre, 30 Fairway Avenue, Paisley, PA2 8DX | 2 | 6 | Paisley | | | |
| SP14 | GRC | Glenburn Resource Centre, 19 Donaldswood Road, Paisley, PA2 8EA | 2 | 6 | Paisley | | | |
| SP15 | BUSHES | Bushes Primary School, , Grampian Avenue, Paisley PA2 8DW | 3 | 6 | Paisley | | | |
| SP16 | SOUTHCH | South Parish Church, 123 Rowan Street, Paisley, PA2 6RZ | 4 | 6 | Paisley | | | |
| SP17 | CHARLES | St Charles Church Hall, 5 Union Street, Paisley, PA2 6DU | 2 | 6 | Paisley | | | |
| SP18 | BREDICC | Brediland Community Centre, 30 Cardell Road, Paisley, PA2 9AF | 2 | 7 | Paisley | | | |
| SP19 | BREDIPS | Brediland Primary School, Achray Drive, Paisley PA2 9DJ | 2 | 7 | Paisley | | | |
| SP20 | RIVERSCC | Foxbar Rivers Community Building, Spey Avenue, Paisley, PA2 0PA | 2 | 7 | Paisley | | | |

| SP21 | HERIOT | Heriot Primary School, 10 Heriot Avenue, Paisley PA2 0DS | 2 | 7 | Paisley |
|------|------------|---|---|----|--------------------|
| SP22 | FOXCC | Foxbar Community Centre, 30 Amochrie Road, Paisley PA2 0LB | 2 | 7 | Paisley |
| SP23 | LANCRGSPS | Langcraigs Primary School, 245 Glenfield Road, Paisley PA2 8QE | 2 | 7 | Paisley |
| SS01 | ELDERS | Elderslie Village Hall, Stoddard Square, Elderslie, PA5 9AS | 5 | 8 | Renfrewshire South |
| SS02 | JOHNSTONCO | Johnstone Castle Community Centre, Pine Crescent, Johnstone PA5 0BX | 3 | 8 | Renfrewshire South |
| SS03 | STDAVIDS | St David's Primary School, West Johnstone Shared Campus, Beith Road, Johnstone, PA5 0BB | 2 | 8 | Renfrewshire South |
| SS04 | COCHRAN | Cochrane Castle Community Centre, 1 Burns Drive, Johnstone PA5 0HJ | 1 | 8 | Renfrewshire South |
| SS05 | FORD | Fordbank Primary School, 23B Teviot Terrace, Johnstone PA5 0NP | 1 | 8 | Renfrewshire South |
| SS06 | SPATES | Spateston Bowling Club, Spateston Road, Johnstone PA5 0SX | 3 | 8 | Renfrewshire South |
| SS07 | THORNPS | Thorn Primary School, 4A Thorn Brae, Johnstone PA5 8HE | 1 | 8 | Renfrewshire South |
| SS08 | HOWVH | Howwood Village Hall, 10 Station Road, Howwood PA9 1BB | 3 | 9 | Renfrewshire South |
| SS09 | STMAGSPS | St Margaret's Church Hall, 49 Graham Street, Johnstone PA5 8RA | 2 | 9 | Renfrewshire South |
| SS10 | JOHNSTH | Johnstone Town Hall, 25 Church St, Johnstone PA5 8EG | 2 | 9 | Renfrewshire South |
| SS11 | THORN | Thorn Primary School, 4A Thorn Brae, Johnstone PA5 8HE | 2 | 9 | Renfrewshire South |
| SS12 | MCKILLINS | McKillop Institute, 2 Main Street, Lochwinnoch PA12 4AJ | 3 | 9 | Renfrewshire South |
| SS13 | KILBARCHSH | Kilbarchan Scout Hall, Barn Green, Kilbarchan PA10 2HG | 3 | 9 | Renfrewshire South |
| SS14 | OLOP | Our Lady of Peace Primary School, Linwood PA3 3PY | 0 | 10 | Renfrewshire South |
| SS15 | BROOKVH | Brookfield Village Hall, 43 Woodside Rd, Brookfield, Johnstone PA5 8UB | 1 | 10 | Renfrewshire South |
| SS16 | BROOKVH | Brookfield Village Hall, 43 Woodside Rd, Brookfield, Johnstone PA5 8UB | 1 | 10 | Renfrewshire South |
| SS17 | TWEED | Tweedie Hall, Ardlamont Square, Linwood PA3 3DE | 4 | 10 | Renfrewshire South |
| SS18 | OLOP | Our Lady of Peace Primary School, Linwood PA3 3PY | 4 | 10 | Renfrewshire South |
| SS19 | BROOKVH | Brookfield Village Hall, 45 Woodside Road, Brookfield PA5 8UB | 1 | 10 | Renfrewshire South |

| | INVERCLYDE AND RENFREWSHIRE WEST | | | | | | | |
|------------------|----------------------------------|---|--|----|-------------------------------------|--|--|--|
| District Code | Place code | Place name | Estimated Stations Council Ward for this district Number | | Scottish Parliamentary Constituency | | | |
| IN03 | HOUSTKK | Houston and Killellan Church Halls, Main Street, Houston | 4 | 10 | Renfrewshire North & West | | | |
| IN04 | CARGILL | Cargill Hall, Lintwhite Crescent, Bridge of Weir PA11 3LJ | 4 | 11 | Renfrewshire North & West | | | |
| IN05 | CARGILL | Cargill Hall, Lintwhite Crescent, Bridge of Weir, PA11 3LJ | 1 | 11 | Renfrewshire North & West | | | |
| IN06 | CARGILL | Cargill Hall, Lintwhite Crescent, Bridge of Weir, PA11 3LJ | 1 | 11 | Renfrewshire North & West | | | |
| IS01 | CARGILL | Cargill Hall, Lintwhite Crescent, Bridge of Weir, PA11 3LJ (Brookfield Village Hall for Socttish Parliamentary and Local Government Election) | 1 | 10 | Renfrewshire South | | | |
| IS02 | HOUSTKK | Houston and Killellan Church Halls, Main Street, Houston | 3 | 10 | Renfrewshire South | | | |

| Respondent | Polling Place | Suggestion/Comment |
|--------------------------------|---|--------------------|
| Johnstone Community Council | All polling places within the Johnstone CC area | No objections |
| Evaluation | | |
| N/A | | |
| Recommendation | | |

| Respondent | Polling Place | Suggestion/Comment |
|--------------------|---------------|---------------------------------------|
| N/A St Ninian's Ha | | That the Tannahill Centre replace St |
| | | Ninian's as the polling place for the |
| | | relevant polling district(s) |

Evaluation

N/A

St Ninian's Hall became unavailable following approval of the last polling plan in 2019. Utilising delegated powers, it was possible to change the polling place to the Tannahill Centre which is located nearby.

The Tannahill Centre is well located withing the polling districts it serves and has good public transport links. The Tannahill Centre has been used as a polling place for the last two elections without incident or comment.

Recommendation

That the Tannahill Centre become the polling place for the relevant polling district(s).

| Respondent | Polling Place | Suggestion/Comment |
|-------------------|---------------|------------------------------|
| Councillor Audrey | Our Lady of | ON-X Leisure Centre, Linwood |
| Doig | Peace Primary | |
| | School | |

Evaluation

The original polling place for this polling district, Linwood Parish Church Hall, became unavailable as a result of serious vandalism following approval of the last polling plan in 2019. Utilising delegated powers, it was possible to change the polling place in the first instance to Linwood High School for the Scottish Parliamentary Election in 2021.

When the High School became unavailable as a result of an exam diet, Our Lady of Peace Primary School was used for the Scottish Local Government Elections in 2022. The School was used without incident or comment While the date of the next UK Parliamentary Election cannot be determined, the dates for the next Scottish Parliamentary and Scottish Local Government elections are known. The current practice of aligning school in-service days would help minimise the impact of elections upon school life.

The ON-X Leisure Centre is located outwith the relevant polling district but this in itself is not a reason to discount its use as polling place instead of the Our Lady of Peace Primary School.

Internally, the ON-X has adequate space to accommodate the four polling stations required. There is plenty of parking to the front of the building, floor surfaces are level and lifts are available to allow those voters with mobility issues to access the area identified as most suitable to accommodate the polling stations.

The main issue taken into account when assessing the suitability of the ON-X relates to its geographic location and the difficulties that may be experienced by voters from polling district NS02 who may have no or limited access to private transport. The ON-X Leisure Centre is accessed via a long driveway from Brediland Road, Linwood and would not be easily accessed on foot by voters originating from beyond Clippens Road on the western side of Linwood. There is no reasonable public transport link.

Our Lady of Peace Primary School is located almost immediately opposite Linwood Parish Church Hall and was used at the last set of elections in 2022 without any reported issues. Every effort will be made to align school in-service days with the dates of known elections in 2026 and 2027. This will help minimise the disruption to school life.

A number of alternatives to schools for use as polling places were considered as part of the last statutory review and changes were made where the alternative premises were suitable.

Recommendation

That Our Lady of Peace Primary School, Linwood become the polling place for the relevant polling district(s).

Relevant Council services were consulted to identify planned developments which might impact on polling arrangements.

New dwellings may not necessarily result in a significant increase in electors as the majority of new dwelling sales go to people already resident in Renfrewshire. These changes should also be viewed in the context of the National Records of Scotland population projections which suggest an overall population growth for Renfrewshire from 177,790 to 182,256 (2.5%) between 2018-2028.

Against this backdrop, 9 wards have been identified which may experience high levels of new house building over the five year period of this review.

These wards, the number of new dwellings, and the estimated increases in electors are as follows:

| Ward | New dwellings | New population* | Additional Electorate** |
|---|---------------|-----------------|-------------------------|
| 1. Renfrew North & Braehead | 306 | 630 | 473 |
| 2. Renfrew South & Gallowhill | 29 | 60 | 45 |
| 3. Paisley Northeast & Ralston | 5 | 10 | 8 |
| 4. Paisley Northwest | 527 | 1086 | 815 |
| 5. Paisley East & Central | 462 | 952 | 714 |
| 6. Paisley Southeast | 140 | 288 | 216 |
| 7. Paisley Southwest | 36 | 74 | 56 |
| 8. Johnstone South & Elderslie | 374 | 770 | 578 |
| 9. Johnstone North, Kilbarchan, Howwood & Lochwinnoch | 104 | 214 | 161 |
| 10. Houston, Crosslee & Linwood | 410 | 845 | 634 |
| 11. Bishopton, Bridge of Weir & Langbank | 1293 | 2664 | 1998 |
| 12. Erskine & Inchinnan | 116 | 239 | 179 |
| Total | 3,802 | 7,832 | 5,877 |

Note * Based on average number of persons per household of 2.06.

Note ** Based on 75% of estimated population.

These increases should be able to be accommodated within the existing arrangements.